
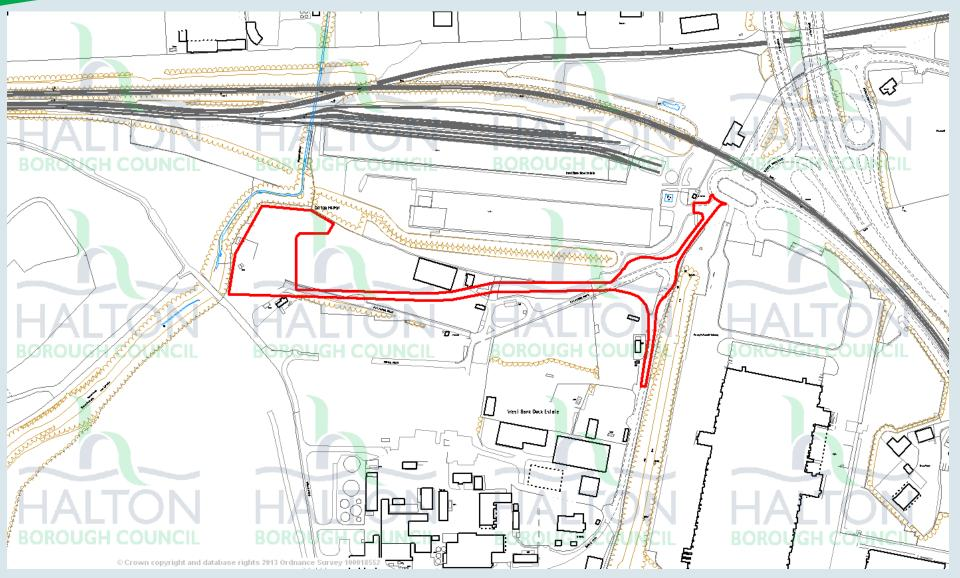


Development Control Committee 7th October 2013







Application Number: 13/00229/FUL

Plan IA: Location Plan






Application Number: 13/00229/FUL

Plan IB: Layout Plan





Application Number: 13/00229/FUL

Plan IC: Proposed Elevations



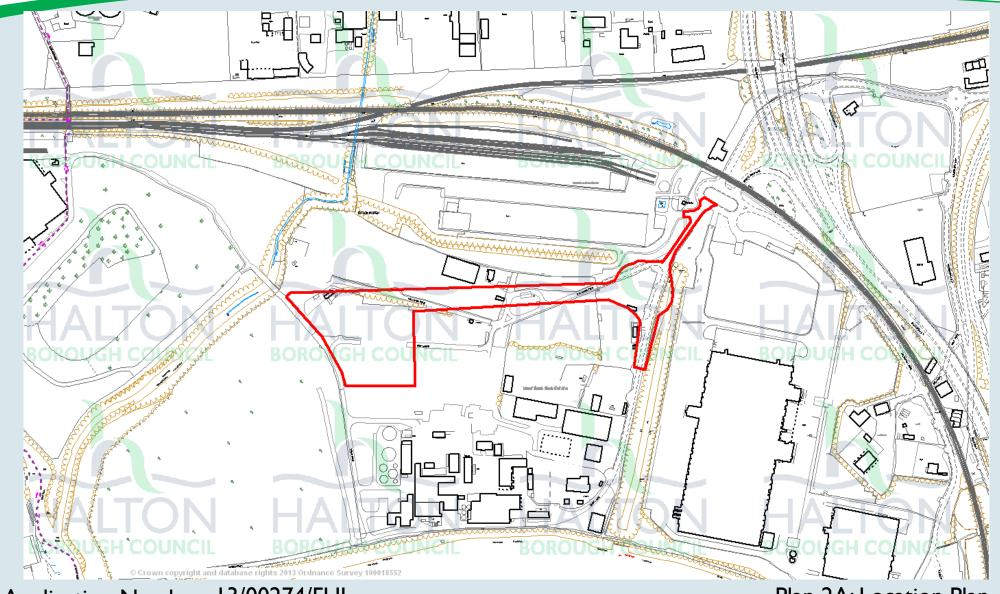




Application Number: 13/00229/FUL

Plan ID: Aerial Photograph





Application Number: 13/00274/FUL

Plan 2A: Location Plan

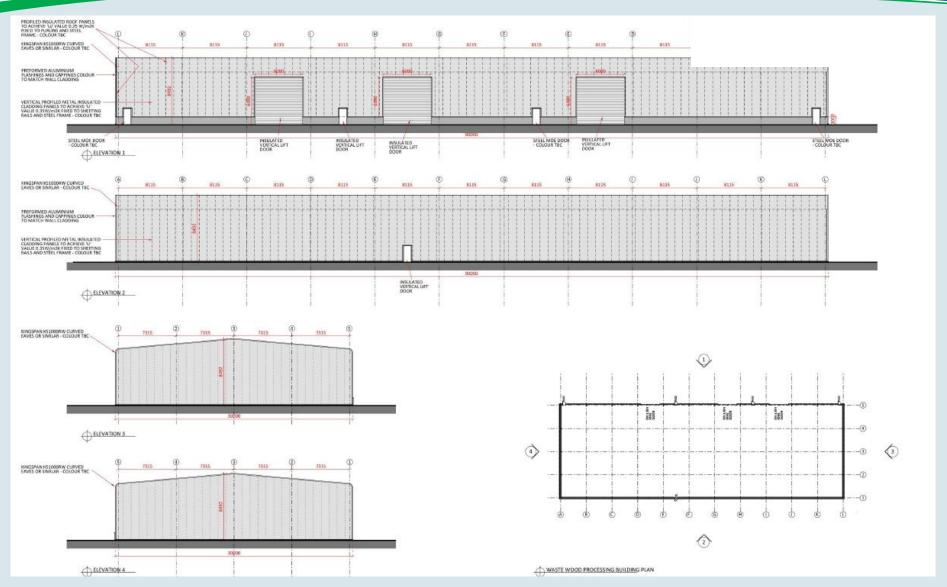






Plan 2B: Layout Plan



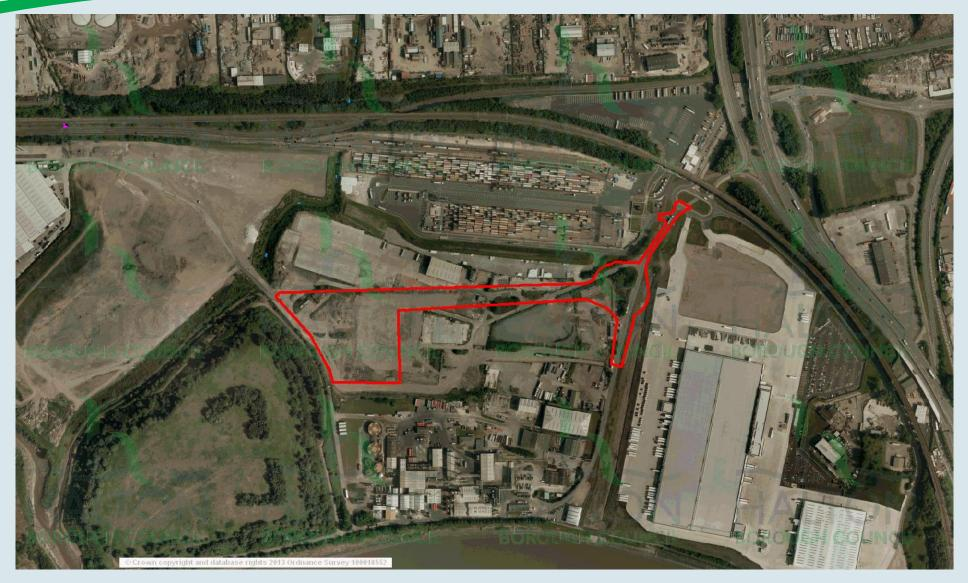


Application Number: 13/00274/FUL

Plan 2C: Proposed Elevations



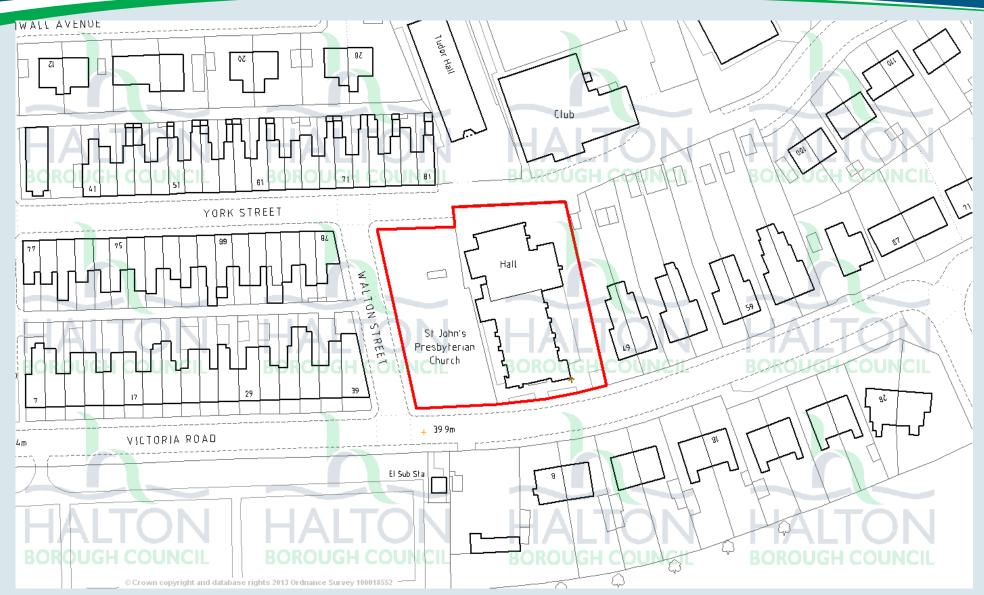




Application Number: 13/00274/FUL

Plan 2D: Aerial Photograph





Application Number: 13/00280/FUL

Plan 3A: Location Plan







Application Number: 13/00280/FUL

Plan 3B: Layout Plan









FIRST ELEVATION



GROUND FLOOR

Plan 3C: Proposed Elevations

Application Number: 13/00280/FUL



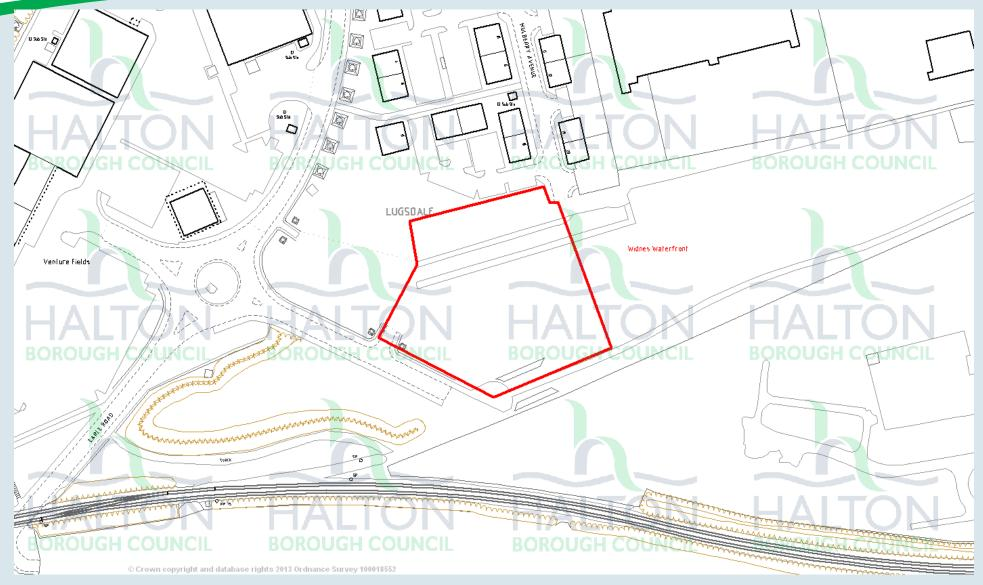




Application Number: 13/00280/FUL

Plan 3D: Aerial Photograph



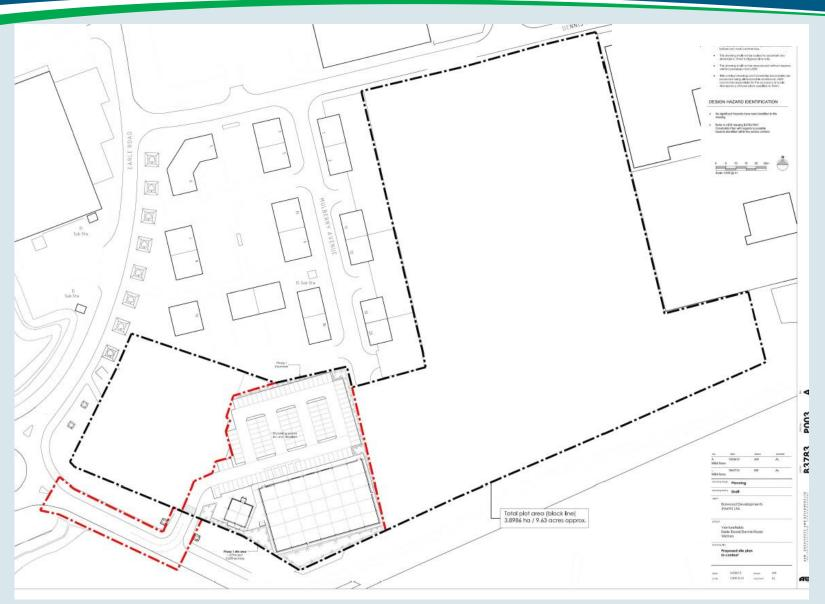


Application Number: 13/00310/FUL

Plan 4A: Location Plan





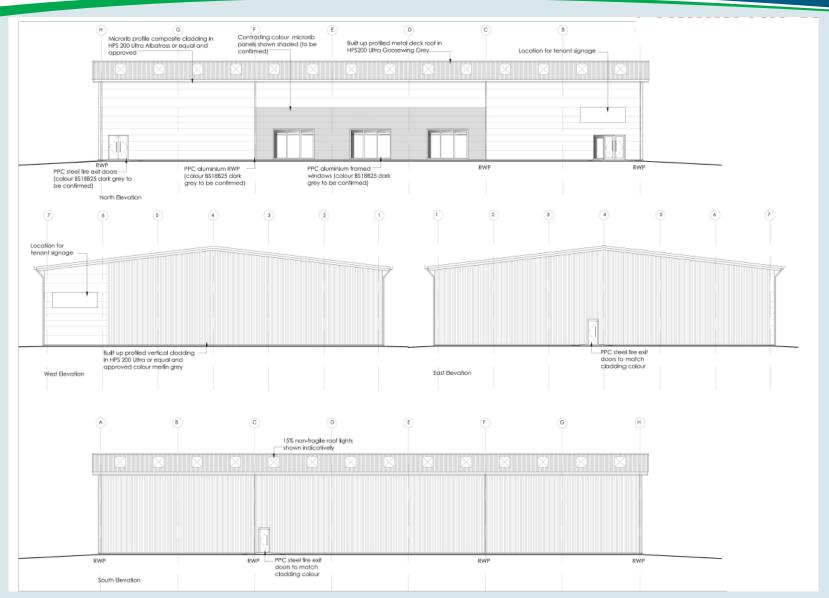


Application Number: 13/00310/FUL

Plan 4B: Layout Plan



Development Control Committee

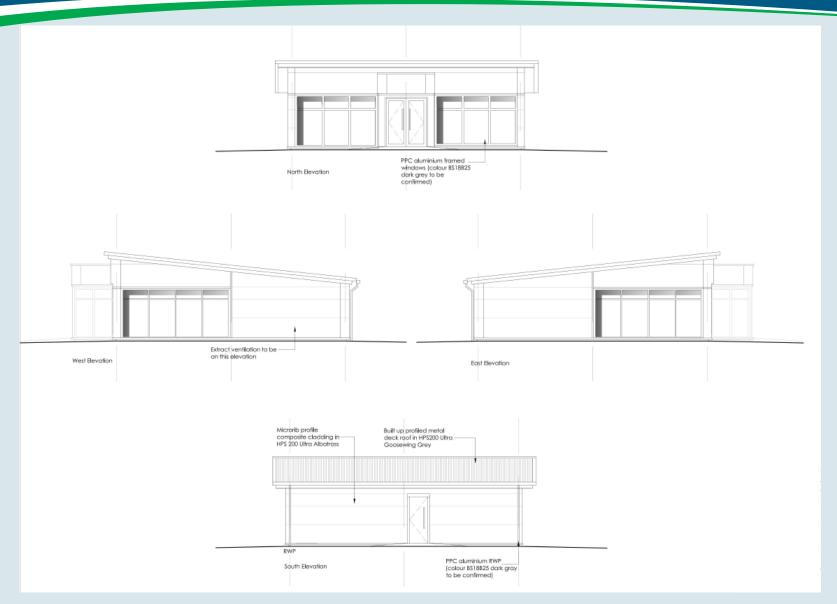


Application Number: 13/00310/FUL

Plan 4C: Proposed Elevations (1)







Application Number: 13/00310/FUL

Plan 4D: Proposed Elevations (2)







Application Number: 13/00310/FUL

Plan 4E: Aerial Photograph